



UN-GGIM: Europe, 12th Plenary (June 2025)

Olive Powell, Office for National Statistics Co-chair (United Kingdom)

Photo by <u>Rowan Simpson</u> on <u>Unspla</u>



Workplan 2025-2027

Pushing for greater implementation of the GSGF within statistical agencies to support greater geostatistical integration globally



Global Coordination



Jordan, Namibia, USA

Strengthen interlinkages and coordination with relevant bodies and groups across the UN to foster stronger collaboration opportunities and widen the use of the GSGF

Identify:

- Activities to be aware / coordinate
- Areas of collaboration
- Opportunities to promote



Global Resources Centre



Indonesia, Norway, Sweden

Develop and maintain a global and authoritative repository for resources on data integration and the operationalisation of the GSGF.

Identify:

- Trends in implementation
- Implementation guide resources
- Gaps in resources
- Reduce duplication



Further tools / Guidance

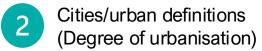
Complement and update the GSGF with relevant technical guidance in line with technological advancements.

Localised geostatistical modelling (Disaggregation)















https://ggim.un.org/meetings/GGIM-committee/15th-Session/documents/

Report

Points for Discussion

Aug 2025: 15th UNGGIM





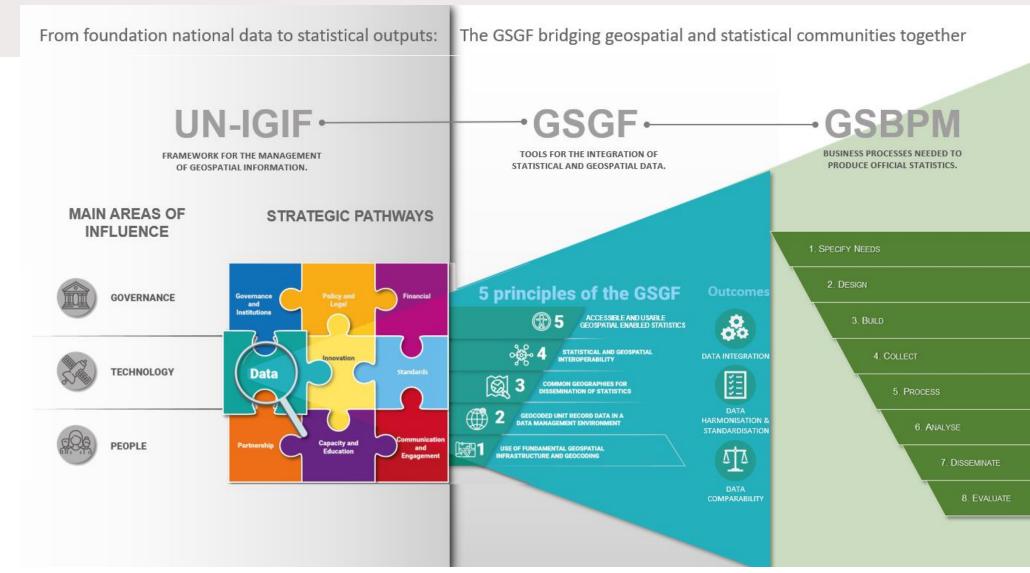


- Endorsement: GSGF v.2.0
- Express Views: UN-IGIF for the Statistical Domain
- Express Views: EG-ISGI's proposed Strategic Vision
- Supporting the endorsement of the UUID concept / decision from UNGEGN
- Report on Workplan (8th meeting priorities)
- Report on EG-ISGI progress in the intersessional period



Why a second edition?

GSGF v2.0






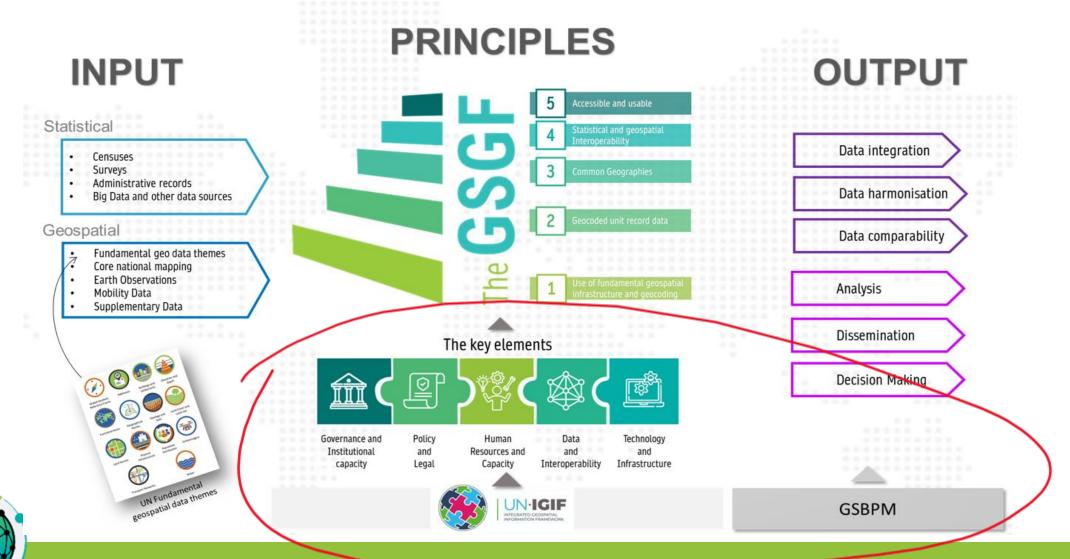
What to expect

GSGF v.2.0





Result



EG-ISGI New Strategy & Vision

Goals Time To Gear Up! UNSC **UNGGIM**

EG-ISGI New Strategy & Vision

Goals



Communication, Exchange / Sharing

- 1. Establish of a Friends of the UNSC Chair Group
- 2. Promote Geospatial integration within agenda and work plan for the UNSC
- 3. Provide a unified vision for NSOs to implement the GSGF across different statistical domains



Data Governance, Availability and Accessibility

- 1. Standardise the approach of stat-geo integration across the different domain
- 2. Promote & leverage the UN-IGIF for the UNSC data governance



Geo Capacity Building

- Consistent inclusion of geo frameworks in UN Statistical functional groups, resources & publications.
- 2. Insertion of UN-IGIF and GSGF into capacity building programmes and training materials in UNSD
- Inclusion of geospatial and geostatistical component in statistical and data literacy programmes



https://ggim.un.org/meetings/GGIM-committee/15th-Session/documents/

Report

Points for Discussion

Aug 2025: 15th UNGGIM







- Endorsement: GSGF v.2.0
- **Express Views:** UN-IGIF for the Statistical Domain
- Express Views: EG-ISGI's proposed Strategic Vision
- Supporting the endorsement of the UUID concept / decision from UNGEGN
- Report on Workplan (8th meeting priorities)
- Report on EG-ISGI progress in the intersessional period



Thanks & Stay in touch!



Claudio Stenner (Brazil) - Claudio.stenner@ibge.gov.br



Olive Powell (UK) - <u>olive.Powell@ons.gov.uk</u>

Mark Iliffe (UN Secretariat) - mark.lliffe@un.org.uk

