## Report from the UN-GGIM: Europe



Carol Agius UN-GGIM: Europe Secretariat

Twelfth Plenary Meeting of UN-GGIM: Europe Brussels, 24-25 June 2025



## Eleventh Plenary meeting of UN-GGIM: Europe June 2024





## 11<sup>th</sup> Plenary meeting of UN-GGIM: Europe, and Joint Plenary with Conference of European Statisticians



## 11<sup>th</sup> Plenary meeting of UN-GGIM: Europe, and Joint Plenary with Conference of European Statisticians

- Highlighted the importance of integrating geospatial and statistical data to enhance national and international development programmes
- High level themes  $\rightarrow$  Data Integration, Artificial Intelligence
- Drafting the post-2030 Development Agenda
- Strongly encouraged the geospatial and statistical communities to actively contribute to its development









# Fourteenth Session UN-GGIM

- Organised the UN-GGIM: Europe Region Meeting
- Participated in the Expanded Bureau Meeting
- Participated in the Inter-regional meeting
- Reported on the UN-GGIM: Europe activities under Agenda item #4 Contribution of regional committees to the global geospatial information agenda
- Prepared and delivered regional responses on all the agenda items put before the Committee of Experts





### Inter-regional cooperation

#### Participation in other regional plenary meetings:

- Eleventh Session of UN-GGIM: Americas, 7 Oct 2024, Mexico
  City, Mexico
- Thirteenth Plenary Meeting of UN-GGIM-Asia Pacific, 26-29 Nov 2024 New Delhi, India
- Twelfth Meeting of the UN-GGIM Arab States 2 6 Feb 2025,
  Jeddah, Saudi Arabia



**UN-GGIM: EUROPE** 

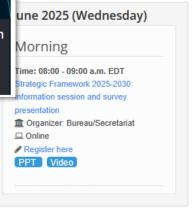




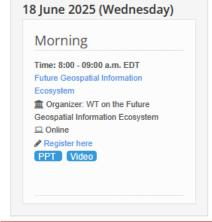
# Inter-regional collaboration

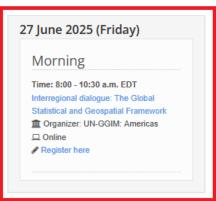
- Inter-regional work plan
- Sharing knowledge across the five UN-GGIM Regions

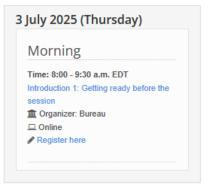
The road to the fifteenth session UN-GGIM (Online events)

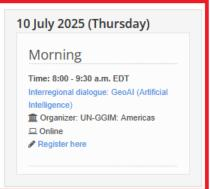














## Contribution to the global Agenda

- Fifth plenary meeting of the High-level Group of the Integrated Geospatial Information Framework and the meeting of the Bureau and its Expanded Bureau of the Committee of Experts
- Volunteered to support the Secretariat in reviewing and organizing the consultations on the UN-GGIM Strategic framework 2025-2030, to present at UN-GGIM15
- UN-GGIM Europe ExCom members participate in international advisory
  Committees of the Centres of Excellence and other High Level and Expert Groups



#### 11<sup>th</sup> Joint UN-GGIM: Europe – ESS – UNECE Meeting in Luxembourg





UN-GGIM: EUROPE



Importance of collaboration and integration of statistical and geospatial information. Despite the challenges, progress has been made, and there is a need for continued efforts to overcome barriers and foster cooperation.

«Think big, and start small».





#### **EFGS Conference 2024**

This recognition honours their exceptional contributions to advancing the integration of geospatial and statistical data, a cornerstone for evidence-based policy-making and sustainable development. Their efforts have set a benchmark for innovation and collaboration in this critical domain.





### Governance of UN-GGIM: Europe

- UN-GGIM: Europe is coordinated and managed by an Executive Committee approved at Regional Plenary Meetings
- The current Executive Committee of UN-GGIM: Europe:

#### Co-Chairs

- Frank Tierolff, Netherlands
- David Henderson, United Kingdom

#### Members

- Ingrid Vanden Berghe, Belgium
- Paul Becker, Germany
- Tomaz Petek, Slovenia
- Janusz Dygaszewicz, Poland
- Darko Vucetic, Serbia
- The Netherlands is responsible for providing the secretariat to UN-GGIM: Europe. The function of the Secretariat of UN-GGIM: Europe is funded and executed by EuroGeographics AISBL through a Service Level Agreement with Kadaster Netherlands originally signed in January 2015, and regularly extended.
- Kadaster Netherlands covered some of the cash costs for some Secretariat activities for the last few years. Moving forward a group of Member States have agreed to form a coalition willing to contribute to collectively cover the cash costs of the Europe Secretariat from 2026. EuroGeographics will continue to cover the human resource cost.





#### Some other activities

- 7<sup>th</sup> High Level Forum in Mexico City
- Collaboration with the other four Regional Committees to deliver the inter-Regional work plan 2025
- Contribute to the steering committee of EFGS, next
- Worked with Eurostat and the UN-GGIM Secretariat to establish project to further the integration of statistical and geospatial information





23-25 September 2025

European Forum for Geography and Statistics

Oslo, Norway






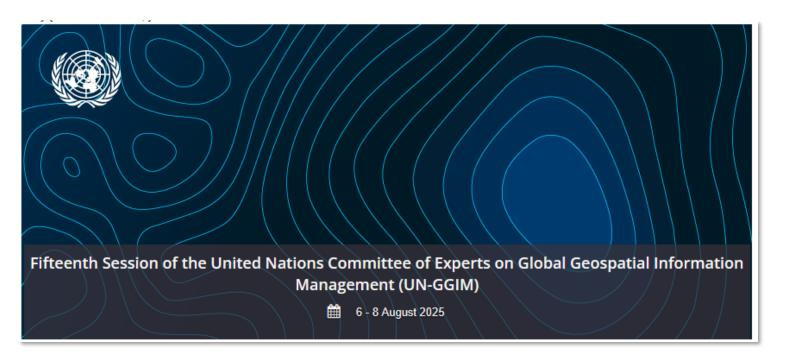
#### Webinar series

- Delivered 4 successful webinars
- 305 total attendees, of which
  244 unique participations
- Covered 50 countries and 5 continents

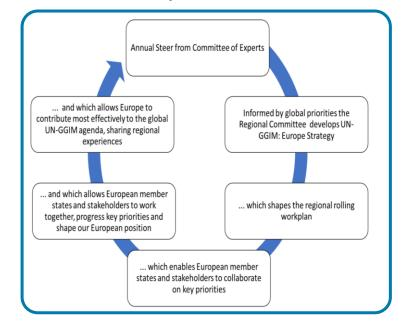
UN-GGIM: EUROPE



### Moving Forward ...



#### UN-GGIM: Europe Work Plan 2026-2030





#### Call to action

- Continue our joined-up approach to working across the UN-GGIM Regional Committees.
- Promote key themes of diversity and inclusion across all UN-GGIM's activities.
- Commit to support the implementation of the revised UN-GGIM Europe Strategy 2025 2030 and the development of the Work Plan 2026-2030





# Thank you for contributing to the success of our regional committee



