



Update on latest activities

Olive Powell, Office for National Statistics Co-chair (United Kingdom)







8<sup>th</sup> Meeting of the EG-ISGI



Nairobi, Kenya



17-19<sup>th</sup> September 2024

## Workplan 2022-2024

Transitioning to the new workplan...

- Expand on the Integrated Geospatial Information Framework for the **Statistical Domain**
- Finalising

Developing capacity-assessment tools and maturity models for statistical and geospatial integration



Leveraging enterprise architecture in the integration of statistical and geospatial information



Review and update the GSGF > **GSGF v.2.0** (including providing guidance on developing user-centric and other geographies)

Finalising

Carrying out activities to strengthen interlinkages with relevant groups in both the statistical and geospatial communities



# Workplan 2022-2024

Transitioning to the new workplan...



Photo by Belinda Fewings on Unsplash



## Workplan 2025-2027

Pushing for greater implementation of the GSGF within statistical agencies to support greater geostatistical integration globally



#### **Global Coordination**



Jordan, Namibia, USA

Strengthen interlinkages and coordination with relevant bodies and groups across the UN to foster stronger collaboration opportunities and widen the use of the GSGF

#### Identify:

- Activities to be aware / coordinate
- Areas of collaboration
- Opportunities to promote



#### **Global Resources Centre**



Indonesia, Norway, Sweden

Develop and maintain a global and authoritative repository for resources on data integration and the operationalisation of the GSGF.

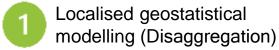
#### Identify:

- Trends in implementation
- Implementation guide resources
- Gaps in resources
- Reduce duplication



#### **Further tools / Guidance**

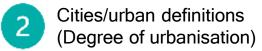
Complement and update the GSGF with relevant technical guidance in line with technological advancements.















---



## EG-ISGI 2025-2027

#### **Steering Group**



#### Team:

- Brazil (co-chair)
- Canada
- Indonesia
- Ireland
- Jordan
- Finland
- Namibia
- Norway
- Sweden
- UK (co-chair)
- USA





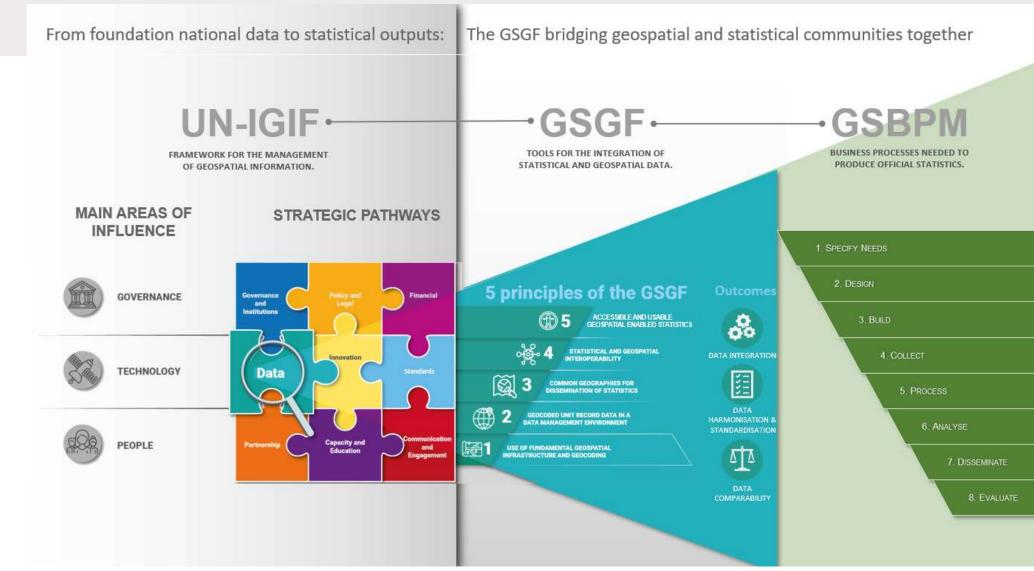
# The Global Statistical Geospatial Framework

2<sup>nd</sup> edition

2025

## Why a second edition?

GSGF v2.0






## What to expect

**GSGF v.2.0** 



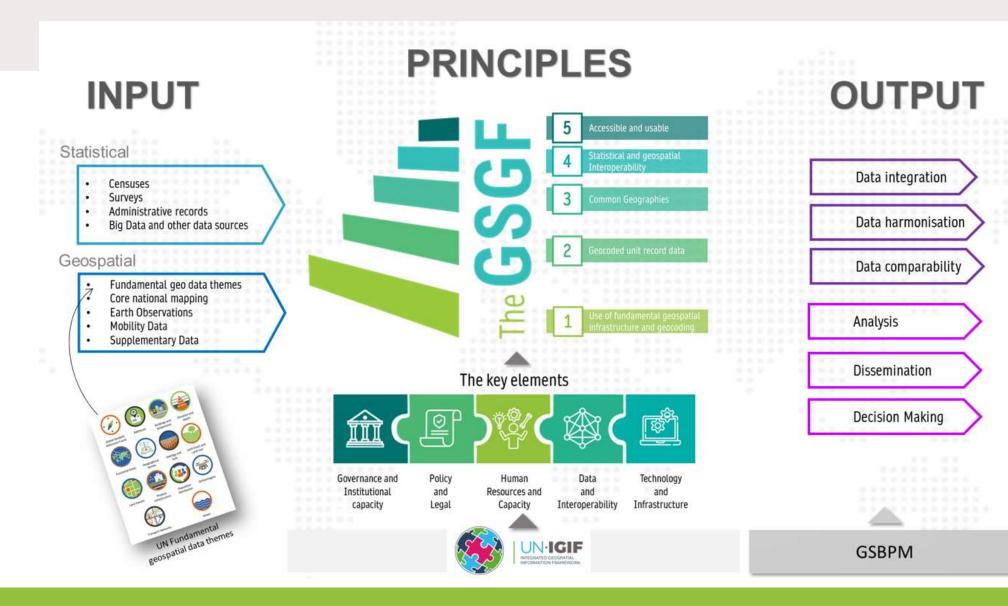
- New look / Branding
- Shorter
- Simpler and clearer
- Focussed on concepts instead of details
- Referencing UN-IGIF and other key frameworks





## Result

#### **Clarified concepts:**



### What Next?

Preparing for...

**Aug 2025: 15th UNGGIM** 







- Endorsement: GSGF v.2.0
- Adoption: UN-IGIF for the Statistical
- View seeking: EG-ISGI's proposed Strategic Vision and GSGF implementation plan
- Supporting the endorsement of the UUID concept / decision from UNGEGN
- Report on Workplan (8<sup>th</sup> meeting priorities)
- Report on EG-ISGI progress in the intersessional period





# Thanks & Stay in touch!



Claudio Stenner (Brazil) - Claudio.stenner@ibge.gov.br



Olive Powell (UK) - olive.Powell@ons.gov.uk

Mark Iliffe (UN Secretariat) - mark.lliffe@un.org.uk



Photo by Max Kleinen on Unsplas